

Study Tour (Bharat Darshan)

of FTP for ASO of 2023 Batch

(28.04.2024-04.05.2024)

FOR
ASSISTANT SECTION OFFICERS OF CSS

REPORT ON STUDY TOUR TAMIL NADU

Prepared by -

RAHUL KHURANA

OT CODE: A85

MINISTRY OF TRIBAL AFFAIRS.

Contents

| SI. No. | Particulars | Page |
|---------|---|-------|
| 1. | Acknowledgement | 03 |
| 2. | Objective of the Tour | 04 |
| 3. | Schedule of Study Tour & NGO attachment | 05-07 |
| 4. | Visit to MAHABALIPURAM temple complex, Mamlapuram, Tamil Nadu - Shore Temple - Krishna Mandapam - Pancha Ratha Temple. | 08-11 |
| 5. | NGO Attachment –Visit Auroville Asharam, Puducherry - Learn "Ever Slow Green" concept and "Auroville Green Practices" | 12-13 |
| 6. | Paradise Beach & Some Other Places in and around Puducherry | 14-16 |
| 7. | Visit to Adiyogi | 17 |
| 8. | Visit to Dodabetta Peak, Tea & Chocolate Factory, Ooty Lake, Pykara Falls | 18-23 |
| 9. | Visit to Mysore Palace | 24-26 |
| 10. | Conclusion | 27 |

Acknowledgement:

At the outset, I would like to convey our sincere gratitude to the Department of Personnel and Training for giving this unique opportunity to participate in the mandatory training programme at the MCRHRD Institute of Telangana. I would also like to convey my sincere thanks to Smt. Usha Rani, Course Director, MCRHRDIT for giving great support.

We are highly indebted to Mr. Sukumar Rao, Senior Faculty and Bharat Darshan Coordinator for his guidance and constant supervision as well as for providing necessary information regarding the project & also for his support in completing the project.

This was a unique experience to work as a group during the visit to Tamil Nadu- Puducherry-Karnataka. I enjoyed the study tour and learned many things during the NGO attachment and Tea-cum-Chocolate Factory Visit as well.

I would also like to express my gratitude to the Director General, MCRHRDIT for providing all necessary support for successful completion of this study tour.

Objective of the Tour

As part of the mandatory ISTM Phase-1 Foundation Training Programme for Assistant Section Officers (ASOs) of 2023 Batch, 01-week Bharat Darshan was organized from 28.04.2024 to 04.05.2024 at Tamil Nadu-Puducherry-Karnataka under the guidance of Dr. Sukumar Rao, Senior Faculty (FTP).

There were 183 participants from different Ministries participating in this Training Programme among which 61 were on the Tamil Nadu-Puducherry-Karnataka route for their Bharat Darshan Study Tour. This study tour was part of the Training Programme and had following objectives: -

- > To expose the Trainees to research and development work being done by the NGO;
- > To familiarize the trainees with India's rich cultural heritage and arts;
- > To develop team spirit, time management, management of crisis and adaptability to various odd situations.

Schedule of Study Tour & NGO attachment

The study tour was organized by MCRHRDIT as part of the mandatory ISTM Phase-1 Foundation Training Programme for Assistant Section Officers (ASOs) of 2023- Batch, from 28.04.2024 to 04.05.2024 at Tamil Nadu-Puducherry-Karnataka route as per the following details:-

DAY 01: 28th APRIL 2024: HYDERABAD - CHENNAI (BY FLIGHT) - MAHABALIPURAM - PUDUCHERRY

10:00 AM: Depart from Hyderabad (26 OTs – BY INDIGO)

10:55 AM: Depart from Hyderabad (35 OTs – BY AIR-INDIA EXPRESS)

11:30 AM: Arrival in Chennai Airport (26 OTs – BY INDIGO)

12:15 PM: Arrival in Chennai Airport (35 OTs – BY AIR-INDIA EXPRESS)

12:30 PM: Depart For MAHABALIPURAM by Bus

01:30 PM: Enroute Lunch at Local Restaurant.

03:00 PM: Proceed to MAHABALIPURAM and visit Sea Shore Temple, Five

Rathas & Arjuna Penance.

06:00 PM: Proceed to PUDUCHERRY and check in to the hotel.

08:00 PM: Dinner at the hotel & Overnight stay at PUDUCHERRY.

> DAY 02: 29TH APRIL 2024: PUDUCHERRY

08:00 AM: Breakfast at Hotel.

09:00 AM: Visit Auroville

12:00 Noon: Visit French Colonies.

01:30 PM: Lunch at Restaurant

06:00 PM: PUDUCHERRY Beach

08:00 PM: Dinner & Overnight stay at PUDUCHERRY.

> DAY 03: 30TH APRIL 2024: PUDUCHERRY – ADIYOGI - COIMBATORE

07:00 AM: Breakfast at Hotel.

09:00 AM: Check out & Departure to PUDUCHERRY Mangrove Forest

10:00 AM: Visit PUDUCHERRY Mangrove Forest

02:00 PM: Departure to Coimbatore

03:00 PM: lunch at Restaurant

11:00 PM: Check in to Hotel & Overnight stay in Coimbatore.

> DAY 04: 01ST MAY 2024: COIMBATORE – COONOOR - OOTY

06:00 AM: Visit to Adiyogi.

10:00 AM: Breakfast at Hotel

12:00 Noon: Departure to Ooty.

02:30 PM: Lunch in Local Restaurant in Ooty

07:00 PM: Check in Hotel in Ooty.

08:00 PM: Dinner & Overnight stay at Ooty with Party games & Dinner.

> DAY 05: 02ND MAY 2024: OOTY

08:00 AM: Breakfast at Hotel.

09:00 AM: Visit Dodabetta Peak

01:00 PM: Lunch at Restaurant

02:30 PM: Visit Tea Factory & Tea Museum

04:00 PM: Boating at Ooty Lake.

07:00 PM: Back to Hotel. Dinner & Overnight stay at Ooty.

> **DAY 06: 03RD MAY 2024: OOTY - MYSORE**

08:00 AM: Breakfast at Hotel.

09:00 AM: Departure from Ooty.

11:00AM: Enroute visit Pykara Lake & Dam.

01:30 PM: Lunch at Restaurant

06:00 PM: Arrive Mysore & Check in at Hotel.

07:00 PM: Free for Shopping in Mysore

09:00 PM: Back to Hotel. Dinner & Overnight stay at Mysore Hotel.

> DAY 07: 04TH MAY 2024: MYSORE - BANGALORE (BY ROAD) / BANGALORE - HYDERABAD (FLIGHT)

08:00 AM: Breakfast at Hotel.

09:00 AM: Visit Chamundi Hills, Mysore Maharaja Palace

01:00 PM: Lunch at Local Restaurant & Departure from Mysore.

06:30 PM: Arrive Bangalore & Drop in Airport (Full Group Departure in the

Same Flight)

08:50 PM: Depart by Air-India Express Airlines to Hyderabad.

10:05 PM: Arrive at Hyderabad Airport.

Sight Seeing In Tamil Nadu, Puducherry And Karnataka

SIGHTSEEING IN CHENNAI TO PUDUCHERRY

MAHABALIPURAM SHORE TEMPLE

The Shore Temple (c. 725 AD) is a complex of temples and shrines that overlooks the shore of the Bay of Bengal. It is located in Mahabalipuram, about 60 kilometres (37 mi) south of Chennai in Tamil Nadu, India.

It is a structural temple, built with blocks of granite, dating from the 8th century AD. At the time of its creation, the site was a busy port during the reign of Narasimhavarman II of the Indian Pallava dynasty.

As one of the Group of Monuments at Mahabalipuram, it has been classified as a UNESCO World Heritage Site since 1984. It is one of the oldest structural (versus rock-cut) stone temples of Southern India.






Krishna's Butterball (MAHABALIPURAM)

- ➤ The Krishna's butterball is a giant balancing rock, 5 meters in diameter, perched on a smooth slope, seemingly defying all laws of physics. It weighs over 250 tons and miraculously stands on an extremely small, slippery area of a hill.
- ➤ This monolithic granite rock found in MAHABALIPURAM, India. Its original name is Vaan Irai Kal. In Tamil language, the original language of the land, it means "Stone of The Sky God".
- ➤ The rock is balanced upon a 4 feet area of the hill and is perilously resting at an angle of 45 degrees. The base of the rock is firmly attached to the hill below. This rock is bigger and heavier than the monolithic stones of Ollantaytambo, Peru. It is also much bigger than the rocks found in the mysterious Machu Picchu.
- ➤ In Hindu mythology Lord Krishna had an insatiable appetite for butter, and as a child, would often sneak a handful from his mother's butter jar. Situated on a hill slope near the Ganesh Ratha this massive natural rock boulder is attributed to a bolus of butter the young Krishna would steal.
- ➤ It's a common sight to see visitors placing hands under the stone posing for pics, which looks as though they are holding it! The rock provides welcome shade if you dare to sit underneath it, and local kids have discovered that the slippery nearby hillside also makes a great natural slide.



Pancha Rathas (MAHABALIPURAM)

➤ The Pancha Rathas (also known as Five Rathas or Pandava Rathas or Ainthinai kovil) is a monument complex at MAHABALIPURAM, on the Coromandel Coast of the Bay of Bengal, in the Kancheepuram district of the state of Tamil Nadu, India. Pancha Rathas is an example of monolithic Indian rock-cut architecture. The complex was initially thought to have carved during the reign of King Narasimhavarman I (630–668 CE.) However, historians such as Nagaswamy attributed all of monuments in MAHABALIPURAM to Narasimhavarman II (c. 690–725 CE) with the discovery of new inscriptions. The complex is under the auspices of the Archaeological Survey of India (ASI) and is part of the UNESCO World Heritage site inscribed by UNESCO as Group of Monuments at MAHABALIPURAM.




➤ Each of the five monuments in the Pancha Rathas complex resembles a chariot (ratha), and each is carved over a single, long stone or monolith, of granite which slopes in north—south direction with a slight incline. Though sometimes mistakenly referred to as temples, the structures were never consecrated because they were never completed following the death of Narasimhavarman I. The structures are named after the Pancha Pandavas and their common wife Draupadi, of epic Mahabharata fame. In order of their size, they include the Dharmaraja Ratha, Bhima Ratha, Arjuna Ratha, Nakula Sahadeva Ratha, and Draupadi Ratha.

Auroville (Puducherry)

- ➤ Auroville is a universal township in the making for a population of up to 50,000 people from around the world. The concept of Auroville an ideal township devoted to an experiment in human unity came to the Mother as early as the 1930s. In the mid1960s, the concept was developed and put before the Govt. of India, who gave their backing and took it to the General Assembly of UNESCO. In 1966 UNESCO passed a unanimous resolution commending it as a project of importance to the future of humanity, thereby giving their full encouragement.
- ➤ The purpose of Auroville is to realise human unity in diversity. Today Auroville is recognised as the first and only internationally endorsed ongoing experiment in human unity and transformation of consciousness, also concerned with and practically researching into sustainable living and the future cultural, environmental, social and spiritual needs of mankind.



At the centre stands the Matrimandir, the "soul of the city", a place for individual silent concentration, in an oval shaped Peace Area surrounded by a lake. Radiating out beyond the lake are four Zones - the Industrial (north), Cultural (north east), Residential (south/south west) and International (west) - each focusing on an important aspect of the town's life. Surrounding the township will be a Green Belt consisting of forested areas, farms and sanctuaries.



Paradise Beach(Puducherry)

- ➤ Paradise beach is a great spot to reach early morning and get a view of the sunrise on the eastern coast. A variety of water sports facilities are available here as well. The travellers can try fishing as well. Fishing rods and nets are easily available for rent.
- > It's a place for family picnics, solo travellers or if you looking for a quiet time by yourself.
- ➤ The island is very well maintained, the shore is clean and water is calm, with soft waves. There is changing rooms and toilets on the island. Also few shacks serve quick bites and lunch. You can also carry home cooked food and beers.
- ➤ The shore is quite vast, so do carry things to entertain, good place to play football, Frisbee or just a run. The place has lots of palm trees so one can relax and take out their picnic bags for lunch, can easily spend 3 4 hours. Best time to go is in the first half of the day.



Some other tourist places visited in and around the <u>Puducherry.</u>

- 1. Mangrove Kayaking Forest
- 2. French Colony
- 3. Arts and Crafts Village
- 4. Arikamedu (Archaeological Site)











Adiyogi (Coimbatore)

- ➤ Adiyogi Statue: The centerpiece of the premises is the 112-foot-tall Adiyogi statue, a mesmerizing depiction of Lord Shiva as the first yogi. The statue's striking presence captivates visitors and serves as a focal point for meditation and introspection.
- ➤ Surrounding Landscape: The Adiyogi premises are surrounded by lush greenery and scenic landscapes, creating a tranquil atmosphere conducive to inner exploration and relaxation. Visitors can take leisurely strolls amidst nature or find quiet spots for contemplation.
- ➤ Yoga Spaces: The premises include dedicated spaces for practicing yoga and meditation. These may include open-air yoga platforms, meditation halls, and tranquil alcoves where visitors can engage in various yogic practices under the guidance of trained instructors.
- ➤ Visitor Facilities: Facilities such as restrooms, seating areas, and informational displays are provided to enhance the visitor experience. Additionally, there may be amenities like cafes or souvenir shops where visitors can relax and purchase mementos of their visit.
- ➤ Educational Resources: Informational displays, signage, and multimedia presentations may be available to educate visitors about the significance of Adiyogi, the history of yoga, and the teachings of Sadhguru Jaggi Vasudev.
- ➤ Programs and Events: The Adiyogi premises often host a variety of programs, workshops, and events related to yoga, meditation, spirituality, and holistic well-being. These offerings cater to individuals of all ages and backgrounds seeking personal growth and transformation.
 - Overall, the Adiyogi premises provide a sacred space for seekers to connect with the essence of yoga, delve into their inner selves, and experience profound moments of peace and self-discovery amidst the beauty of nature.



Dodabetta Peak

- ➤ Doddabetta Peak is the highest mountain peak in the Nilgiri Mountains at 2,637 meters (8,652 feet) .
- > It is located in the Nilgiris District of Tamil Nadu, India, and is 9 km from Ooty on the Ooty-Kotagiri Road.
- ➤ The term Doddabetta means Big Mountain in Badaga language. It is a combination of two words Dodda meaning big and Betta which means mountain

> Cultural significance

 The peak is frequently visited by travel aficionados interested in outdoor pursuits like trekking and is a top place to visit in Ooty for nature and adventure lovers.

> Ecology and biodiversity

• The slopes of Doddabetta are covered with thick shola thickets. Shola are a unique type of tropical montane forests that grow on higher mountain regions. These broad-leaved forests interspersed with montane grasslands are a retreat to the eyes of the visitors.

> Tourism and recreation

- Doddabetta Peak is a top place to visit in Ooty for nature and adventure lovers.
- The peak is frequently visited by travel aficionados interested in outdoor pursuits like trekking.
- Tourists move up to the summit to enjoy the inspiring sunrise and sunset. Bird watching is another activity visitors get engaged in provided they reach the peak early morning.

 Telescope House- There is an observatory at the top of Doddabetta with two telescopes available for the public. It was opened on 18 June 1983 and is run by the Tamil Nadu Tourism Development Corporation (TTDC)





The Tea Factory & The Tea Museum

> A Glimpse into the Past:

The Nilgiris is one of the pioneers in tea production and export.
 Railway lines were built to transport tea from Nilgiris to Cochin. A large number of Indians are ardent lovers of this beverage which originated in China.

➤ Origin:

 The Ooty tea factory situated four kilometres away from Ooty city also has a tea museum. By visiting the factory, you will get to learn on the history of tea in India and its evolution in the Nilgiris hills. It will also tell you about the origin of different kinds of tea leaves used across the world.

> Where it Stands

 The Tea Factory & Museum is situated on Doddabetta Road in Ooty, amidst the blue hills of Nilgiris.



Ooty Lake

> A Glimpse into the Past

- Ooty Lake is an artificial lake constructed by John Sullivan in 1824.
- The lake was originally intended to be used for fishing with ferries being used to travel across the lake.
- The lake is an impressive spot in Nilgiris district.
- The lake spans over 65 acres.

> Ecology and biodiversity

Flora

- The lake is surrounded by a variety of flora, making it a popular tourist destination.
- The region is part of the Western Ghats, which is one of the most biodiverse regions in the world.
- The lake has a variety of trees and plants, including tropical, semitropical, and temperate vegetation.
- There are never-ending ranges of tea-gardens, grasslands, fine pine, eucalyptus, and Shola vegetation, serving domicile to some 650 species of plants and trees.

Fauna

- The lake also has a variety of birds and animals, ranging from the sleepy Indian rock python to the majestic King cobra.
- Among the mammals, the elusive panther is the most exotic you find here.
- The forests are rumored to harbor the big cat Tiger, towards the Karnataka side of the forest.
- Some parts of the Ghats near Ooty form a critical section of one of the elephant corridors in South India. These parts are deemed protected and are out of bounds for visitors unless accompanied by forest officials.

> Tourist Attractions

The lake has boating facilities, garden, amusement parks, and 7D cinemas.



> VISIT TO PYKARA FALL & DAM

The Pykara is the largest river in the District. It is considered very sacred by the Todas. The Pykara river rises at Mukurthi peak. It passes through hilly tract, generally keeping to North and turns to West after reaching the Plateau's edge. It gets down majestically in a series of cascades; and the last two falls of 55 meters and 61 meters are known as Pykara falls. They are about 20 kms from Ooty. The Pykara Lake is about 21 kms from Ooty on the Ooty-Mysore road. Boating on the Pykara lake is enjoyable. A restaurant is also available. Wenlock Downs, a vast Expanse of grassy meadow on way to Pykara, is a favorite picnic location and is very popular with the movie makers of this country.



Mysore Palace

> A Glimpse into the Past

- Mysuru Palace, also known as Amba Vilas Palace, is a historical palace and a royal residence.
- It used to be the official residence of the Wadiyar dynasty and the seat of the Kingdom of Mysore.
- The first palace inside the Old Fort was built in the 14th century, which was set ablaze and reconstructed multiple times.
- The current structure was constructed between 1897 and 1912, after the Old Palace burnt down, the current structure is also known as the New Fort.

> The Art of Building

- The palace is a three-story, gray granite, Indo-Saracenic building capped by a five-story tower that culminates in a gilded dome.
- The construction cost was placed at Rs 41,47,913 (around \$30 million adjusted to inflation) and the palace was completed in 1912.

> Strategic significance

- The palace is in the center of Mysore, and faces the Chamundi Hills eastward.
- Mysore is commonly described as the 'City of the Palaces', and there are seven palaces including this one.

➤ Origin

 The land on which the palace now stands was originally known as mysuru (literally, "citadel").

Where the Monument Stands

• Mysuru Palace is located in Mysore, Karnataka, India.

> Cultural significance


• Mysore Palace is one of the most famous tourist attractions in India, with more than six million annual visitors.

> Era of construction

The palace was constructed between 1897 and 1912.

> The Divine Connection

 The palace has a temple dedicated to the Hindu goddess Chamundeshwari.









Conclusion and Learnings

The Bharat Darshan tour was an enriching experience, exposing participants to a diverse range of cultural, historical, and natural wonders across Tamil Nadu, Puducherry, and Karnataka.

The gratitude expressed towards the Department of Personnel and Training, the MCRHRD Institute of Telangana, and the various individuals involved in organizing and facilitating the tour reflects the appreciation for the opportunity provided and the support received.

From exploring iconic sites like Krishna's Butterball at MAHABALIPURAM and Pancha Rathas to experience the tranquility of Auroville and the natural beauty of places like Ooty and Dodabetta Peak, it's evident that participants had a well-rounded exposure to India's heritage and natural splendour.

Some of the key learnings from the tour are:

- India is a land of contrasts and contradictions, where the ancient and the modern, the rural and the urban, the rich and the poor, the traditional and the contemporary coexist and interact.
- India has a rich and glorious history and culture, which is reflected in its monuments, temples, forts, palaces, museums, art, literature, music, dance, festivals, cuisine and customs.
- India has a diverse and rich ecology and biodiversity, which is manifested in its forests, mountains, rivers, lakes, deserts, islands, coasts, wetlands, grasslands and wildlife.

The study tour was a valuable and enjoyable part of our cadre training programme. We are grateful and thankful to the MCR HRDIT, the Course Director, the Study Tour Committee, and Officials for making this tour possible and successful. We are also thankful to our fellow participants for making this tour fun and friendly. We hope to apply and share our learnings and experiences from this tour in our future work and life. We also hope to visit these places again and explore more of our incredible India. Jai Hind!